RECORD OF SURVEY

WITHIN A PORTION OF THE SW 1/4 OF SECTION 21, TOWNSHIP 20 NORTH, RANGE 14 EAST, W.M., KITTITAS COUNTY, WASHINGTON

NOTES:

- 1. THE PURPOSE OF THIS SURVEY IS TO ILLUSTRATE AND DELINEATE THE PARCELS, AS SHOWN HEREON, AND TO FACILITATE SATISFYING THE CONDITIONS FOR APPROVAL FOR AN APPLICATION FOR A BOUNDARY LINE ADJUSTMENT SUBMITTED SEPARATELY TO KITTITAS COUNTY.
- 2. THIS SURVEY WAS PERFORMED USING A TRIMBLE S7, 3" TOTAL STATION WITH RESULTING ACCURACY THAT MEETS OR EXCEEDS STANDARDS PER WAC 332-130-090.
- 3. THIS SURVEY DOES NOT PURPORT TO SHOW ALL EASEMENTS, ENCUMBRANCES, OR RESTRICTIONS OF RECORD OR OTHERWISE.
- FOR ADDITIONAL SURVEY AND REFERENCE INFORMATION, SEE THE FOLLOWING:
 - R1. PLAT OF BIG CREEK AFN 333307 VOLUME 4 OF PLATS, PAGE 21 & 22 DATED: OCTOBER 18, 1966.
 - R2. SCHMAUS NO. 4 PLAT (P-07-55) AFN 201504070004 BOOK 12 OF PLATS, PAGE 130-132 DATED: APRIL 7, 2015
 - R3. RECORD OF SURVEY
 AFN 201801190014
 VOLUME 41 OF SURVEYS, PAGE 91 & 92
 DATED: JANUARY 19, 2018
 - R4. RECORD OF SURVEY
 AFN 200306200053
 BOOK 29 OF SURVEYS, PAGE 11
 DATED: JUNE 20, 2003
 - R5. RECORD OF SURVEY
 AFN 511364
 BOOK 15 OF SURVEYS, PAGE 141
 DATED: MARCH 21, 1988
 - R6. SHORT PLATS
 AFN 200502100003
 BOOK H OF SHORT PLATS, PAGE 5
 DATED: FEBRUARY 10, 2005
 - R7. RECORD OF SURVEY
 AFN 444449
 BOOK 7 OF SURVEYS, PAGES 57-58
 DATED: AUGUST 1980
 - R8. RECORD OF SURVEY
 AFN 534986
 BOOK 17 OF SURVEYS, PAGE 16
 DATED: NOVEMBER 13, 1990

AND THE SURVEYS REFERENCED THEREON, ALL RECORDS OF KITTITAS COUNTY, STATE OF WASHINGTON.

- 5. ALL FIELD WORK FOR THIS PROJECT WAS PERFORMED BETWEEN JULY OF 2018 AND JUNE OF 2019. ALL MONUMENTS SHOWN AS FOUND WERE LOCATED DURING THE COURSE OF THIS SURVEY.
- 6. THE BASIS OF BEARING SHOWN HEREON IS THE SAME AS THAT SURVEY AS RECORDED IN BOOK 17 OF SURVEYS, PAGE 16, RECORDS OF KITTITAS COUNTY, STATE OF WASHINGTON.

OWNER:

MICK SANTA 1091 BIG CREEK ROAD CLE ELUM, WA 98922

KITTITAS COUNTY PARCEL AND MAP NUMBER:

540536 20-14-21033-0006

LEGAL DESCRIPTION:

PER CHICAGO TITLE INSURANCE COMPANY SUBDIVISION GUARANTEE POLICY NO.: 72156-46709769

PARCEL 1 OF THAT CERTAIN SURVEY RECORDED NOVEMBER 13, 1990, IN BOOK 17 OF SURVEYS, PAGE 16, UNDER AUDITOR'S FILE NO. 534986, BEING A PORTION OF SOUTHWEST QUARTER OF SECTION 21, TOWNSHIP 20 NORTH, RANGE 14 EAST, W.M., IN THE COUNTY OF KITTITAS, STATE OF WASHINGTON.

REVISED LEGAL DESCRIPTION:

PARCEL 1 OF THAT CERTAIN SURVEY RECORDED NOVEMBER 13, 1990, IN BOOK 17 OF SURVEYS, PAGE 16, UNDER AUDITOR'S FILE NO. 534986, BEING A PORTION OF SOUTHWEST QUARTER OF SECTION 21, TOWNSHIP 20 NORTH, RANGE 14 EAST, W.M., IN THE COUNTY OF KITTITAS, STATE OF WASHINGTON.

AND

THE WEST 6.60 FEET OF PARCEL H OF THAT CERTAIN SURVEY RECORDED MARCH 21, 1988, IN BOOK 15 OF SURVEYS, PAGE 141, UNDER AUDITOR'S FILE NO. 511364, RECORDS OF KITTITAS COUNTY, WASHINGTON; BEING A PORTION OF THE SOUTH HALF OF SECTION 21, TOWNSHIP 20 NORTH, RANGE 14 EAST, W.M., IN THE COUNTY OF KITTITAS, STATE OF WASHINGTON.

OWNER:

JAY AND KATHLEEN AFFLERBAUGH 1901 SCOTT DRIVE CLE ELUM, WA 98922

KITTITAS COUNTY PARCEL AND MAP NUMBER:

919036 20-14-21030-0008

LEGAL DESCRIPTION:

PER CHICAGO TITLE INSURANCE COMPANY SUBDIVISION GUARANTEE POLICY NO.: 72156-46709769

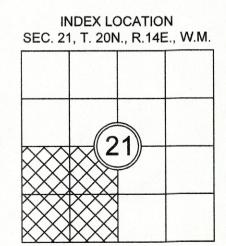
PARCEL H OF THAT CERTAIN SURVEY RECORDED MARCH 21, 1988, IN BOOK 15 OF SURVEYS, PAGE 141, UNDER AUDITOR'S FILE NO. 511364, RECORDS OF KITTITAS COUNTY, WASHINGTON; BEING A PORTION OF THE SOUTH HALF OF SECTION 21, TOWNSHIP 20 NORTH, RANGE 14 EAST, W.M., IN THE COUNTY OF KITTITAS, STATE OF WASHINGTON.

REVISED LEGAL DESCRIPTION:

PARCEL H OF THAT CERTAIN SURVEY RECORDED MARCH 21, 1988, IN BOOK 15 OF SURVEYS, PAGE 141, UNDER AUDITOR'S FILE NO. 511364, RECORDS OF KITTITAS COUNTY, WASHINGTON; BEING A PORTION OF THE SOUTH HALF OF SECTION 21, TOWNSHIP 20 NORTH, RANGE 14 EAST, W.M., IN THE COUNTY OF KITTITAS, STATE OF WASHINGTON.

EXCEPT

THE WEST 6.60 FEET OF SAID PARCEL H



AUDITOR'S CERTIFICATE


FILED FOR RECORD, THIS ______DAY OF _____

2019, AT _____M., IN BOOK _____OF SURVEYS AT PAGE _____

AT THE REQUEST OF DIRECT SURVEYING.

JERALD V. PETTIT _____

COUNTY AUDITOR _____DEPUTY AUDITOR



SURVEYOR'S CERTIFICATE

THIS MAP CORRECTLY REPRESENTS A SURVEY MADE BY ME OR UNDER MY DIRECTION IN CONFORMANCE WITH THE REQUIREMENTS OF THE SURVEY RECORDING ACT AT THE REQUEST OF MICK SANTA IN APRIL 2019.


SAMUEL R. WARD DATE
WASHINGTON STATE CERTIFICATE NO. 52843

BOUNDARY LINE ADJUSTMENT NO.

PREPARED FOR MICK SANTA

WITHIN A PORTION OF THE SW 1/4 OF SECTION 21
TOWNSHIP 20 NORTH, RANGE 14 EAST, W.M., KITTITAS COUNTY, WA

SURVEYED BY: SRW	DRAWN BY: MAGG	CHECKED BY: SRW	APPROVED BY: SRW
DATE JULY 2019	APSSM JOB NO.: 1	385002 ACAD NAME	: 1385002 BLA.DWG



JUL 10 2019

Kittitas Co. CDS

13221 SE 26th Street, SUITE BELLEVUE, WA 98005 (425) 625-6749 of 2

SHEET